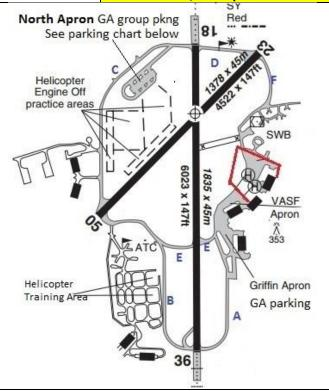
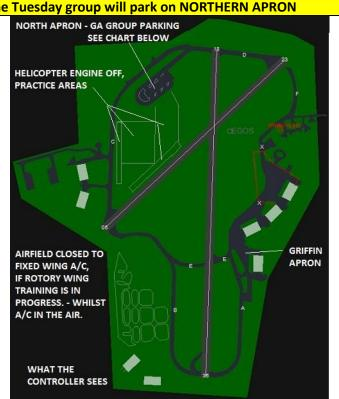
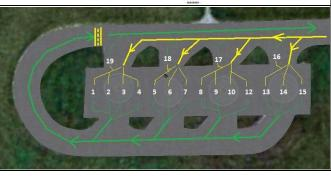
AIRFIELD NAME AND ICAO		November 21	SHAWBIRY RAF					Central	
CALLSIGN (A/C RADIO)		Shawbury Tower					122.100		
CALLSIGN (ES/VATSIM)		EGOS_TWR					Elev. 246ft		
LOCATION		Lat N052.47.62.000			Long W002.40.08.000		VFR Conspicuity		
LOCATION GEOGRAPHIC		6nm NNE of Shrewsbury					App.120.770		
CHART SOURCE UK MIL A		IP/PInG/FSX Shawbu			ury is the main RAF Helicopter		Talk Down 123.300		
METAR AIRPORT		EGOS 122.350		training base. For all classes of RAF Helios			QFE= QNH -8 HPscls		
NAV AIDS (FSX / PLANG3)		VOR SWB 116.80 Fixed V		Fixed W	Wing operations ONLY when NO HELICO		OPTER TRAINING		
RUNWAY		Headings	Dimension		Surface	RUNWAY and taxiway m	ay markings and LIGHTING		
		18 / 36	1835M x 45M		Asphalt	are NON-STANDARD.).		
		05 / 23	1378M x 45M		Asphalt	Variable Helio circuits =	= NO DEADSIDE		
AIRSPACE/TRA	CLASS G	Transition level 3000ft. A7000 inside Squ				Squirrel Apron and the I	Northern Har	nger are	
NS ALT QNH		training area - CONTROLLED AIRSPACE fenced off with an 8ft high c						k fence <mark>.</mark>	
CIRCUITS	HELIOs: Variable 700ft to 1500 ft; variable circuits; Fixed wing Normally 1500ft ALL LH.								
NO FLY AREAS	Shrewsbury and Telford below A2000. All other villages and airfields/airstrips within Shawbury								
	training area, not below A1500/QFE,1000ft								
LOCAL HAZARDS	Shawbury is the main RAF rotary wing training base, flying helicopters from basic training a/c to all								
	operational helicopter types. Light A/C flying in/out of EG2L and EGCV - Special LFA and routes								
	apply. Ternhill, EGOE, is used as a satellite training A/F by Shawbury.								
HELICOPTER	Visiting helicopters should follow fixed wing procedures and ATC instructions. Expect to be parked								
OPERATIONS	clear of any Fixed wing A/C.								
SPECIAL RULES	The Shawbury training area (Sfc - A7000) should be treated by visiting A/C as a CMATS.								
REMARKS	UP TO 6 GA A/C will park on GRIFFIN. The Tuesday group will park on NORTHERN APRON								







NORTH APRON
INBOUND: Follow YELLOW ROUTE.
PLEASE PARK in sequence as shown.
IF NEEDED 16>19 are turnarounds.

OUTBOUND: Follow GREEN ROUTE. IF inbound traffic, HOLD as shown / INSTRUCTED.

ALL PILOTS: PLEASE PUT YOUR A/C CALLSIGN AFTER YOUR NAME.

NOT TO BE USED FOR REAL WORLD OPERATIONS