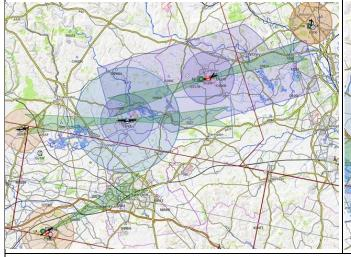
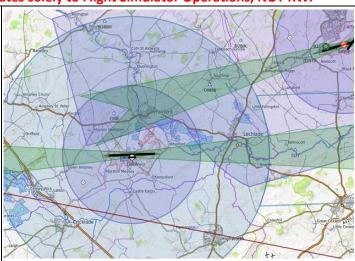
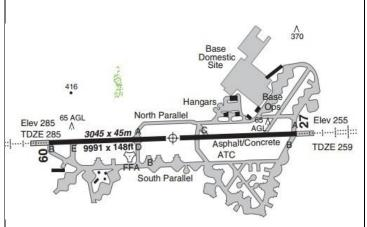
AME	November 23 FA		FAI	RFORD RAF	EGVA	west
	Fairford ⁻			Tower	124.800	L
	EGVA			_TWR	Brize_App 127.25	
	N051.41.01.0	00		W001.47.40.000 Elev. 286		
GEO.	7nm North o	Swindon;	Swindon; 9nm S SW of Brize Norton; 19nm SW EGKB		QFE=QNH-9Hpsc	
IRCE	Various	Fairfor	Fairford now has 3 functions. It is operated by the USAF; It is a major RAF			
ort	EGVA 135.455	standby Airfield who prepare it for USAF deployments. and it is the home of				
ILS 09	/27 111.100 the annual Fairfor			rd Royal International Air Tattoo.		
09/2	27 3045M x 4	5M Asp	phalt	CMATZ is controlled by Brize Norton approach. Note that		
Class	D CMATZ Class D Sfce. > A3000			Brize 08 centreline is 1.5nm North of the Airfield.		
Norm	Normally to the South. 27LH; 09RH. 1000ft QFE.					
Local	Local villages below A1000; Brize MATZ North and North East of the Airfield unless cleared by Brize.					
Birds; Military A/C of all types; ALL military A/C have precedent. PPR may be refused.						
As Fixed Wing, Circuits 700Ft QFE. unless otherwise advised.						
Fairfo	Fairford should be considered as an operational Airfield at all times. Although few movements are					
more	more usual. Fairford may host any USAF A/C, from the U2; Raptor; B52; Spirit to attack helicopters.					
REMARKS SPECIAL NOTE: The information herein relates solely to Flight Simulator Operations, NOT RW.						
	GEO. RCE Dort ILS 09 09 / 2 Class Norm Local Birds As Fix Fairfo more	N051.41.01.00 GEO. 7nm North of RCE Various OOT EGVA 135.455 ILS 09/27 111.100 09 / 27 3045M x 4 Class D CMATZ Cla Normally to the Sou Local villages below Birds; Military A/C o As Fixed Wing, Circu Fairford should be comore usual. Fairford SPECIAL NOTE: The	N051.41.01.000 GEO. 7nm North of Swindon; RCE Various Fairfor standb ILS 09/27 111.100 the an 09 / 27 3045M x 45M As Class D CMATZ Class D Sfce. Normally to the South. 27LH; (Local villages below A1000; Br Birds; Military A/C of all types As Fixed Wing, Circuits 700Ft (Fairford should be considered more usual. Fairford may host SPECIAL NOTE: The informatic	Fairford EGVA N051.41.01.000 GEO. 7nm North of Swindon; 9nm S SW RCE Various Fairford now has standby Airfield with annual Fairford 09 / 27 3045M x 45M Asphalt Class D CMATZ Class D Sfce. > A3000 Normally to the South. 27LH; 09RH. 1000 Local villages below A1000; Brize MATZ I Birds; Military A/C of all types; ALL military As Fixed Wing, Circuits 700Ft QFE. unless Fairford should be considered as an open more usual. Fairford may host any USAF SPECIAL NOTE: The information herein	Fairford Tower EGVA_TWR N051.41.01.000 GEO. 7nm North of Swindon; 9nm S SW of Brize Norton; 19nm SW EGKB RCE Various Fairford now has 3 functions. It is operated by the Ustandby Airfield who prepare it for USAF deployment the annual Fairford Royal International Air Tattoo. 09 / 27	Fairford Tower EGVA_TWR N051.41.01.000 GEO. 7nm North of Swindon; 9nm S SW of Brize Norton; 19nm SW EGKB RCE Various Fairford now has 3 functions. It is operated by the USAF; It is a major EGVA 135.455 ILS 09/27 111.100 Fairford Royal International Air Tattoo. O9 / 27 3045M x 45M









PILOTS: PLEASE PUT YOUR A/C CALLSIGN AFTER YOUR NAME.

NOT TO BE USED FOR REAL WORLD OPERATIONS