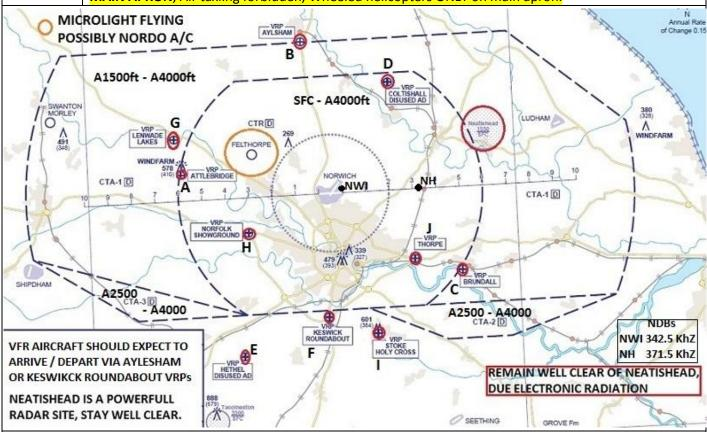
AIRFIELD NAME		November 23		NORWICH			EGSH	North	
CALLSIGN (A/C RADIO)		Norwich Tower					124.255		
CALLSIGN (ES/VATSIM)		EGSH_TWR					Elev. 117ft		
LOCATION		Lat N052.40.33		3.000 Long E001.16.58.000			Conspicuity		
LOCATION GEOGRAPHIC			2.8nm N of Norwich City					Radar119.355 .	
CHART SOURCE		NATS	ALL A/C. ON DEPARTURE, climb straight ahead			Dir. 128.330			
METAR AIRPORT EGSH		l 128.630		to 1000ft QFE [1050FT QNH] BEFORE TURNING,			QFE= QNH-4 HPscls		
NAV AIDS	NDB; NWI 3	342.50kHz	UNLESS INSTRUCTED OTHERWISE BY ATC.		ILS runway 27 110.900				
RUNWAYS	Headings	ngs Dimension		Surface	DO NOT CRO	SS the CITY of NORW	VICH BELOW A2000ft		
	09 / 27	1841m x 45	īm	Asphalt	IF BACKTRAC	CKING, USE THE 'ALERT' PANS TO TURN ROUND.			
AIRSPACE	CLASS	Transition	Transition		Airspace above Class C GA A/C MUST REM		IAIN VMC WITHIN THE		
		level 3000f	level 3000ft		Lon.IFR 19500 Alt CTA/CTR, A		OLLOW ATC INSTRUCTIONS.		
CIRCUITS	1000FT QFI	QFE Variable, as instructed by ATC. Normally-NORT					TH. NO OH Join	S	
LOCAL HAZARDS	BIRDS- Overflights, dawn/dusk, Rooks. Gulls anytime.								
	GA & Microlight A/C, Felthorpe, 4nm NW.								
	Helicopter winch training takes place north of the runway, at anytime								
REMARKS	Stand 22(14) (West Apron) Air Ambulance only								
	Light A/C Grass parking, West apron can be accessed from taxi D or E. Caution Helipad.								
	The A/P services offshore rigs and also provides extensive IFR and helicopter training.								
HELICOPTER OPERATIONS	Light helicopters, not always required to use runway, AVOID overflying local residential areas, request								
	intended routing and follow ATC instruction.								
	DEPARTURES DIRECT FROM STANDS/HELIPADS STRICLY FORBIDDEN.								
	LIGHT Helicopters may be permitted to use designated HOLDS, by ATC								
	MAIN APRON, Air taxiing forbidden, Wheeled helicopters ONLY on main apron.								



VRPs: If A/F busy expect to enter / depart CTA via Keswick, Stoke or Aylesham.

A. Attlebridge

B. Aylesham

C. Brundall

D. Coltishall

E. Hethal A/F

F. Keswick Roundabout

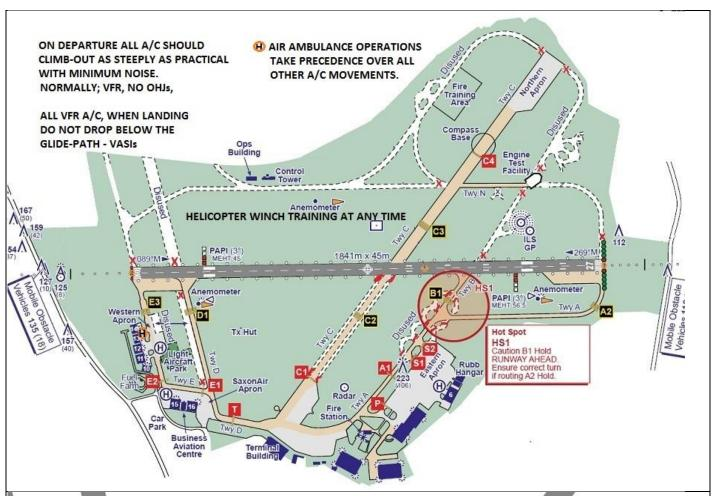
G. Lenwade Lakes

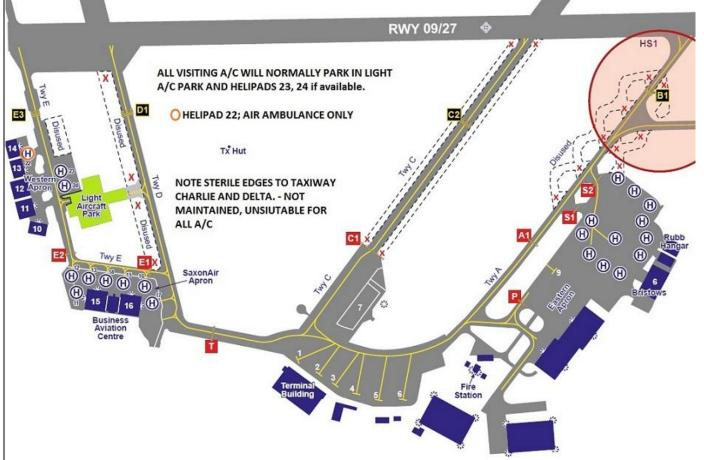
H. Northfolk Showground

I. Stoke Holy Cross

J. Thorpe

ALL VFR A/C should navigate to avoid local villages.





ALL PILOTS: PLEASE PUT YOUR A/C CALLSIGN AFTER YOUR NAME.

NOT TO BE USED FOR REAL WORLD OPERATIONS